

For Sale

## Land

6.56 Acres



#### 1712 Congress Parkway South

Athens, Tennessee 37303

#### **Property Features**

- 6.56 acres
- +/-475' of frontage
- Zoned B-3 (INTENSIVE BUSINESS DISTRICT)
- At traffic light across from Lowe's Home Improvement
- · 2016 taxes: \$11,280.61
- Price: \$1,895,000 (\$288,872 / acre)



For more information:

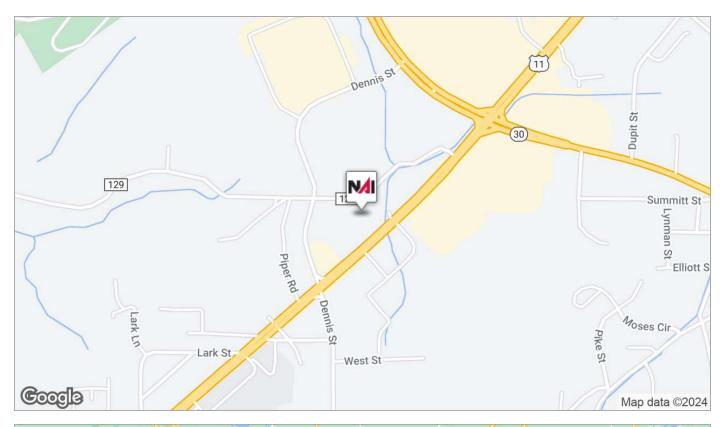
#### James Roberson, SIOR, CCIM

+1 865 777 3038 • jroberson@koellamoore.com

NO WARRANTY OR REPRESENTATION, EXPRESS OR IMPLIED, IS MADE AS TO THE ACCURACY OF THE INFORMATION CONTAINED HEREIN, AND THE SAME IS SUBMITTED SUBJECT TO ERRORS, OMISSIONS, CHANGE OF PRICE, RENTAL OR OTHER CONDITIONS, PRIOR SALE, LEASE OR FINANCING, WITHDRAWAL WITHOUT NOTICE, OR ANY SPECIAL LISTING CONDITIONS IMPOSED BY OUR PRINCIPALS. NO WARRANTIES OR REPRESENTATIONS ARE MADE AS TO THE CONDITION OF THE PROPERTY OR ANY HAZARDS CONTAINED THEREIN. UNLESS THERE IS AN AGREEMENT STIPULATING OTHERWISE, THE AFFILIATE BROKERS OR BROKERS NAMED WITHIN REPRESENT THE OWNER OR LANDLORD.

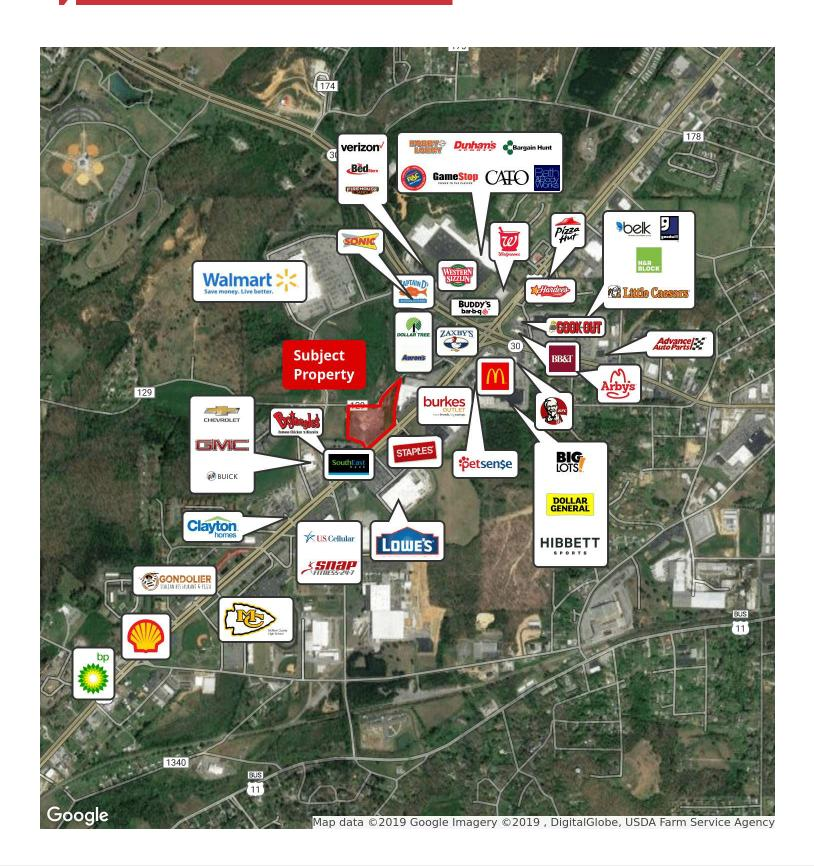
NAI Koella | RM Moore 255 N Peters Road, Suite 101 +1 865 531 6400

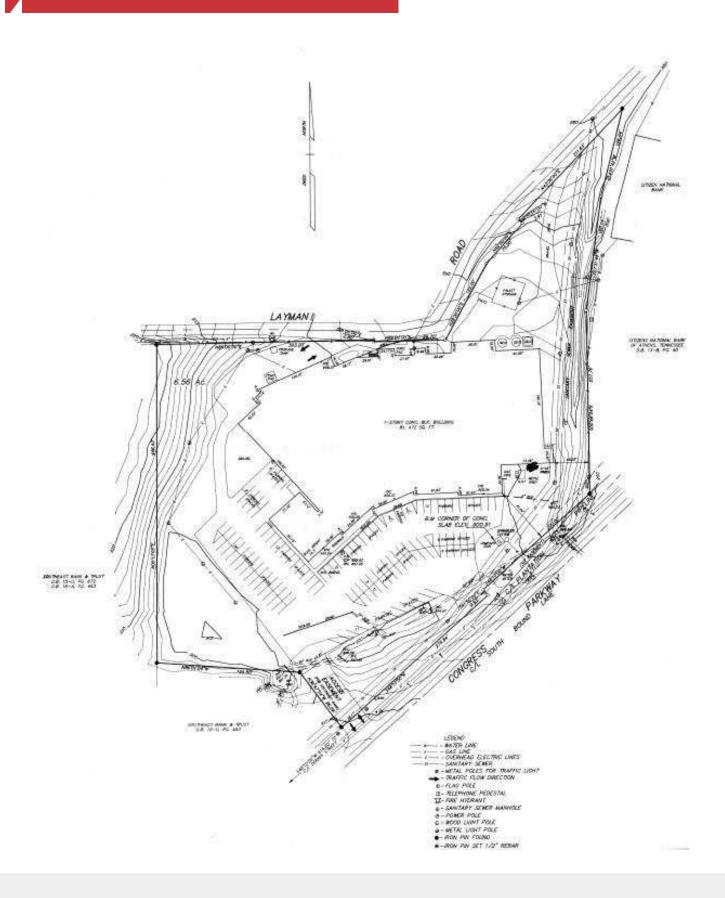
www.koellamoore.com

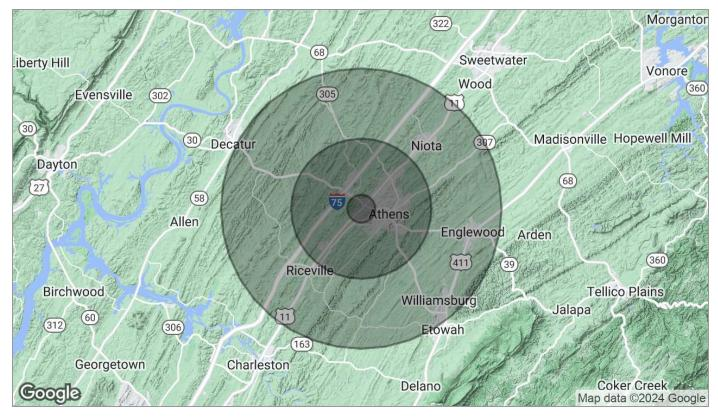












| Population                           | 1 Mile        | 5 Miles          | 10 Miles           |
|--------------------------------------|---------------|------------------|--------------------|
| TOTAL POPULATION                     | 1,765         | 20,904           | 43,550             |
| MEDIAN AGE                           | 38.0          | 38.9             | 40.1               |
| MEDIAN AGE (MALE)                    | 35.6          | 37.9             | 39.4               |
| MEDIAN AGE (FEMALE)                  | 41.0          | 40.1             | 41.1               |
|                                      |               |                  |                    |
|                                      |               |                  |                    |
| Households & Income                  | 1 Mile        | 5 Miles          | 10 Miles           |
| Households & Income TOTAL HOUSEHOLDS | 1 Mile<br>731 | 5 Miles<br>8,500 | 10 Miles<br>17,491 |
|                                      |               |                  |                    |
| TOTAL HOUSEHOLDS                     | 731           | 8,500            | 17,491             |

<sup>\*</sup> Demographic data derived from 2020 ACS - US Census



# Decatur Pike

